

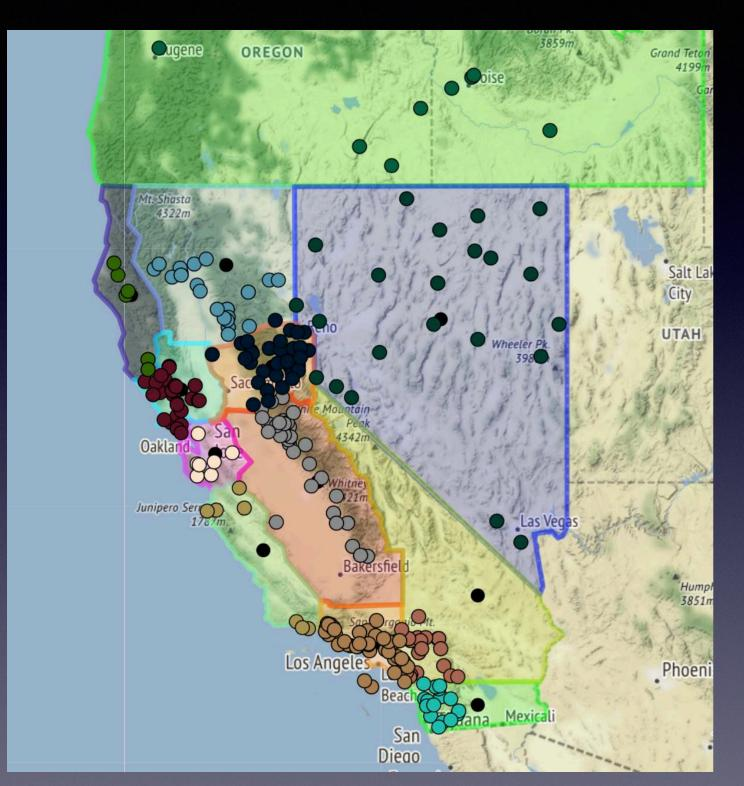
Experiences from the 'San Diego County model' and application to San Mateo County...

Dr. Graham Kent Director, Nevada Seismological Lab University of Nevada, Reno

8

ALERTWildfire Team

<u>ALERTWildfire</u>



University Consortium: Nevada, UC San Diego & Oregon

started in 2013, *AlertTahoe* Tahoe Prosperity Center

2018 EOY Install Base ~85 cameras

2019 and beyond – SDG&E, SCE, PG&E, NVE, BLM, USFS, counties, and others... 300+ new cameras in '19

ALERTWildfire—http://www.alertwildfire.org

Installations: California, Nevada, Oregon, Idaho and Washington

- near infrared, HD PTZ cameras
- on demand time lapse
- integrated lightning map
- Amazon Web Services—"Public, S3 infinite scale"
- smart power system—power savings in "off season"
- · distributed, works on desktop, laptop and mobile
- 600+ fires supported in 2016-18; 1000+ to date

Why ALERTWildfire?

- (I) reduce response time to wildfires
- (2) ability to scale resources up or down within seconds of confirmation or discovery
- (3) follow fire behavior in real-time
- (4) provide critical info to first responders and pubic during an explosive phases, where timely evacuations can save lives
- (5) after containment, provide a watchful eye to reduce the likelihood of re-ignition

Kincade Fire-Oct. 23rd, 2019

-first glimpse, 9:31 PM

Kincade Fire



GeyserPeak X:+60.14 Y:-3.63 Z:1.0 CalFireLNU.tknecht.10-23T21:33 © Nevada Seismo Lab 2019/10/23 21:43:14.43

-2X scale up (save 35 minutes)

Kincade Fire realtime observations of rate of spread



GeyserPeak X:+76.41 Y:-1.21 Z:1.0 CalFireLNU.scriss.10-23T21:52 © Nevada Seismo Lab 2019/10/23 21:59:21.06




AlertNorthBay

Pepperwood Preserve-reburn, Tubbs Fire scar



Cave Fire-Nov. 25th, 2019

Cave Fire-extreme spotting behavior



Santa Barbara Mesa-6 PM

Lilac Fire-Dec. 7th, 2017



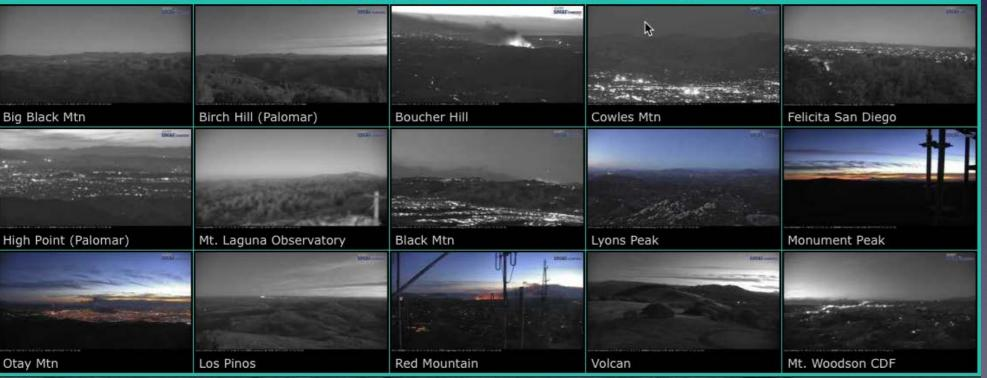
ALERTWildfire

- -public interface
- -Lilac Fire
- -visible





Tahoe Camera Sites | BLM Camera Sites | SoCal Camera Sites



Nevada Seismological Laboratory, © 2014. Mackay School of Earth Sciences & Engineering UNR College of Science



University of California San Diego

-crowd-sourced,
21st century


fire lookout

towers

Lilac Fire Dec. 7th, 2017—6 s since last camera move



Lilac Fire Dec. 7th, 2017—shortly after 9-1-1 call



Nearly a year later ...


Fire near Mt. Woodson Nov. 12th, 2018



Axis-Woodson X:-3.76 Y:-9.87 Z:3.0 CFMVU:aking:4.0m UCSD 2018/11/12 13:40:03.54

Every fire has a story...

Arson Spree—2 dozen+ fires near south shore, Lake Tahoe (2016)




Arson Fire, Ih45m later, knocked down in high winds



High Wind Discovery and Knock Down

Deer Fire, Bonny Doon Tower



Thanks to Ridge Wireless, Mike Lyon and Matthew Kaufman

It takes a village... and dozens and dozens of contacts in Sonoma County alone!

...and support from SDG&E, SCE, PG&E, BLM, USFS, Sonoma Water, many counties, Tahoe Prosperity Center (NGO) and many others

...and hundreds of WISP towers in California (& across the west) to scale rapidly.

Current Coverage: Working with CalFIRE CZU, College of San Mateo, Santa Clara County/Fire and Ridge Wireless

